FURUNO

SATELLITE COMPASST



AMAZING MULTI-GNSS SATELLITE COMPASS™



Utilizing four separate GNSS Antennas for the ultimate in responsiveness, the SCX-20 and SCX-21 set a new standard for reliable and accurate heading for all of your marine electronics.

Traditionally, a Satellite Compass™ calculates heading using one baseline between two antennas; the SCX-20/21's four antennas can calculate heading information using any one of the six baselines drawn between the four antennas.

ANTENNA 4

ANTENNA 3

The unprecedented quad-antenna design of the SCX-20 and SCX-21 makes them capable of calculating extremely accurate heading, pitch, roll, and heave information. They are the perfect heading solution for complex vessel installations where the view of satellites may sometimes be obstructed.





The SCX-20 is a perfect companion unit for the NAVpilot-300.

The SCX-20 and SCX-21 are designed with simplicity in mind and can be mounted virtually anywhere on the vessel.



EXPERIENCE SUPERIOR ACCURACY

The SCX-20 and SCX-21 enhance the performance of on-board equipment such as Radar, Fish Finders, Sonar, and Autopilots. Accurate heading information empowers your NAVpilot to keep a better course, saving time, fuel, and money on every voyage; meanwhile, precise pitch, roll, and heave information stabilizes the display for many Furuno Fish Finders and Sonars, allowing for an accurate presentation even in the roughest of seas.

RADAR/PLOTTER

True echo trails are available when the SCX-20 or SCX-21 is connected to your Furuno Radar, helping to determine own ship's movement as well as the movement of other vessels. Accurate speed and heading data ensures that target trails are displayed smoothly and accurately, without the jagged, zig-zag appearance common to compasses with a higher degree of deviation.

FISH FINDER

Even in heavy seas, accurate heave compensation from SCX-20 or SCX-21 enable Fish Finders such as the FCV-1150 or NavNet TZtouch/TZtouch2/TZtouch3 to show you an unwavering presentation of the seabed, without the undulations caused by sea conditions.

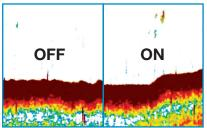
SONAR

Accurate pitch and roll information allows Furuno Sonar systems to display a steady image on the screen, even in foul weather.


TRUE MOTION TARGET TRAILS



HEAVING COMPENSATION



PITCH & ROLL COMPENSATION



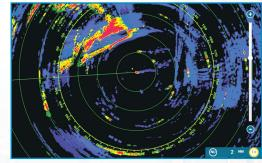
RADAR ECHO TRAIL ZIG-ZAG DOMINATION

TESTED. PROVEN. SUPERIOR.

When connected to Furuno SCX-20/21, the Radar's echo trails hold steady and clearly depict an accurate echo trail thanks to the SCX-20/21's amazing accuracy.

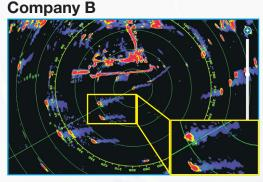
FURUNO SCX-20/21

Company A

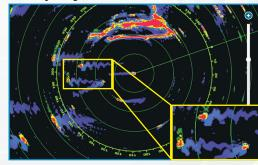


Company A's satellite compass fails to uphold a steady heading, making echo trails virtually unintelligible.

Company B's heading accuracy fluctuates by +/- 3° with a slower update, causing an echo trail that has a wide zig-zag pattern.



Company C



Company C's heading accuracy fluctuates by +/- 5° with a faster update, causing an echo trail that is indistinguishable and confusing.

MORE ACCURATE

SCX-20/21 < COMPANY B < COMPANY C < COMPANY A

LESS ACCURATE

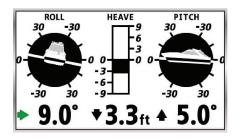
RELAY CRITICAL DATA

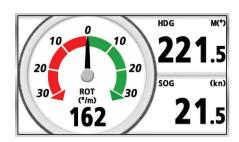
Effortlessly connect with existing Furuno systems in order to elevate your awareness of own vessel and the surrounding area by displaying critical information across several products including NavNet TZtouch MFD's, NAVpilot-300, FI-70, and GP-39! Initial setup can be done from NavNet series MFD, NAVpilot-300 and GP-39.





- 3-Axis Speed
- Pitch, Roll, Heave
- Rate of Turn (RoT)
- Heading (HDG)

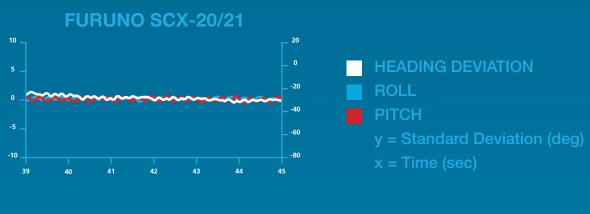


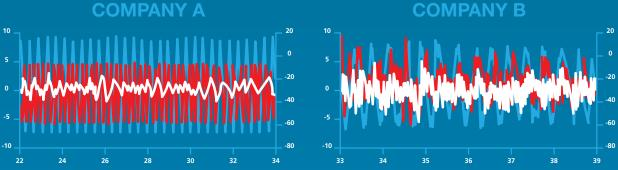




SCX-20/21 SATELLITE COMPASST

- Perfect for NavNet TZtouch MFD, NAVpilot-300, and WASSP installations
- Outputs accurate Time, Position, Heading, COG/SOG, ROT, Roll/Pitch/Heave 3-Axis Speed, Air Temperature and Air Pressure data
- Unprecedented heading accuracy for Radars, Sonars, and Navigation
- Utilizes four Multi GNSS (GPS, QZSS, GLONASS, Galileo) antennas
- 1.0 degree heading accuracy, 0.02 knot speed accuracy
- Lightweight antenna only 1.0kg!





Test Conditions:



INTERCONNECTION DIAGRAM

NMEA2000® Network Configuration:

GENERAL

Frequency 1575.42 MHz (GPS/Galileo/QZSS/SBAS)

1602.5625 MHz (GLONASS)

Tracking Code C/A (GPS/QZSS/SBAS), E1B (Galileo), L10F (GLONASS)

Attitude Heading/Roll/Pitch: 1.0° rms (static) 0.5° rms (dynamic)

Timing (1PPS) Accuracy: 50µs (SCX-21 only)

Settling Time 60 seconds approx.

Position Accuracy

GPS: 5m approx. (2 drms, HDOP < 4) MSAS: 4m approx. (2 drms, HDOP < 4) WAAS: 3m approx. (2 drms, HDOP < 4)

Position Fix Time 50 seconds approx.

Update Interval

Attitude: 50 Hz MAX Position: 10 Hz MAX

Ship Speed Accuracy

SOG: 0.02 kn rms (tracking satellites 5 or more)

0.2 kn rms (tracking satellites 3 or more)

VBW: 0.02 kn rms (tracking satellites 5 or more, at antenna position)

0.08 kn rms (tracking satellites 5 or more, at another position) 2.0% of ship's speed or 0.2 kn, whichever is greater (tracking

satellites 3 or 4)

Pressure 850 to 1100 hPa (temp range: 0° C to $> 50^{\circ}$ C), \pm 1.0 hPa (offset

adjustment)

Temperature -20°C to $> 55^{\circ}\text{C}$ (relative wind: ≥ 4 kn), $\pm 2.0^{\circ}\text{C}$ (offset adjustment)

POWER SUPPLY

Standard: 12-24 VDC: 0.2-0.1 A (4 LEN @ 9 VDC)

INTERFACE

Ports

SCX-20: 1 Port NMEA2000

Input 059392/904, 060160/416/928, 061184, 065240, 126208/720,

130847

Output 059392/904, 060928, 061184, 065280, 126208/464/720/992/993/

996/998, 127250/251/252/257/258, 129025/026/029/538/539/540,130310/312/314/316/577/578/816/817/818/819/822/823,

130833/834/842/843/845/846/847 3 Ports NMEA0183, Tx 3 Ch, Rx 2 Ch

1 Port PPS, RS-485, rising edge detecting

Data Sentences

SCX-21:

Input: AAM*, APB*, BOD*, BWC*, BWR*, RMB*, TLL*, XDR, XTE*
Output: AAM*, APB*, BOD*, BWR*, DTM, GGA, GLL, GNS, GSA, GSV, HDG,

HDT, HRM, POS, RMB*, RMC, ROT, THS, TLL*, VBW, VTG, XTE*, ZDA

 ${\sf GPatt,\,GPhve,\,GPimu,\,pidat,\,SDmrk^*,\,GPmsv,\,hdcom}$

P Sentences *: GP-39 REQUIRED ENVIRONMENTAL CONDITIONS

Ambient Temperature: -25°C to +55°C (storage: -30°C to 70°C)

Relative Humidity: 95% or less at +40°C

Degree of Protection: IP56

EQUIPMENT

Cable Assembly SCX-20: FRU-NMEA-PMMFF cable (6m)

SCX-21: FRU-CF-F cable (15m) SCX-20: Roof or Pole Mount

Standard SCX-21: Pole Mount ONLY
Optional Supply Installation materials, spare parts

Interface Unit:

SCX-20: FI-70 SCX-21: GP-39

KEY: T-connector Standard Option SCX-20 **NavNet Series** FI-70 NAVpilot-300 NMEA0183 Network Configuration: **PPS** Radar SCX-21 GP-39 Autopilot Video Plotter DRX **Current Indicator Scanning Sonar** (WASSP) AIS PC w/ Converter NMEA0183 TD x3 RD x **UNIT DIAGRAMS** SCX-20 w/ roof mount 1.4 kg (3.0 lbs) AIR VENT (BOTTOM) <u>20-040-</u>1108 GASKET 4 - Ø7 FIXING HOLES 20-040-1107 ROOF MOUNT PEDESTAL ØK25 CABLE ENTRY SCX-20 w/o mount 1.0 kg (2.2 lbs) ØB25 Cable entry AIR VENT (BOTTOM 090±0.5 NAMEPLATI **ROW MARK** CABLE CONNECTOR <u>3 -</u> Ø6 FIXING HOLES <u>Antenn</u>a unit PLATFORM DETAIL FOR A (SCALE: 1/1) SCX-20/21 w/ pole mount 1.2 kg (2.64 lbs) AIR VENT (BOTTOM) NAMEPLA 090±0.5 BOW MARK ROW MARK 3-M5 FIXING HOLES <u>1-14 UN</u>S 1B 20-040-1105 Antenna fixture 20-040-1118(T5) LOCK NUT VIEW A

FURUNO ELECTRIC CO., LTD.
Japan www.furuno.com
FURUNO U.S.A., INC.
U.S.A. www.furunousa.com
FURUNO PANAMA S.A.
Republic of Panama www.furuno.com.pa
FURUNO (UK) LIMITED
U.K. www.furuno.co.uk
FURUNO NORGE A/S
Norway www.furuno.no

FURUNO DANMARK A/S
Denmark www.furuno.dk
FURUNO SVERIGE AB
Sweden www.furuno.se
FURUNO FINLAND OY
Finland www.furuno.fl
FURUNO POLSKA Sp. Z o.o.
Poland www.furuno.pl
FURUNO DEUTSCHLAND GmbH

FURUNO FRANCE S.A.S.
France www.furuno.fr
FURUNO ESPAÑA S.A.
Spain www.furuno.es
FURUNO ITALIA S.R.L.
Italy www.furuno.it
FURUNO HELLAS S.A.
Greece www.furuno.gr
FURUNO (CYPRUS) LTD
Cyprus www.furuno.com.cy

FURUNO EURUS LLC
Russian Federation www.furuno.ru
FURUNO SHANGHAI CO., LTD.
China www.furuno.com/cn
FURUNO CHINA CO., LTD.
Hong Kong www.furuno.com/cn
FURUNO KOREA CO., LTD
Korea
FURUNO SINGAPORE

Ø25.6

PT FURUNO ELECTRIC INDONESIA
Indonesia www.furuno.id
FURUNO ELECTRIC (MALAYSIA) SDN. BHD.
Malaysia www.furuno.com/my
BEWARE OF SIMILAR PRODUCTS
All brand and product names are trademarks, registered trademarks, or service marks for their respective holders.
SPECIFICATIONS SUBJECT TO
CHANGE WITHOUT NOTICE
Printed in U.S.A.

Catalog No. 1-A-19113SK

CA000001393